

Advancing the Lockerby East Property TSX-V:SPC

Corporate Presentation | Q1 2024



Disclaimer



Forward-Looking Statements

This Presentation contains certain information that may constitute "forward-looking information" under applicable Canadian securities legislation about SPC Nickel Corp. ("SPC Nickel", "SPC"). Forward-looking information includes statements about strategic plans, including future operations, future work programs, capital expenditures, discovery and production of minerals, price of nickel, timing of geological reports and corporate and technical objectives. Forward-looking information is necessarily based upon a number of assumptions that, while considered reasonable, are subject to known and unknown risks, uncertainties, and other factors which may cause the actual results and future events to differ materially from those expressed or implied by such forward-looking information, including the risks inherent to the mining industry, adverse economic and market developments. There can be no assurance that such information contained in such information. Accordingly, readers should not place undue reliance on forward-looking information. All forward-looking information contained in this Presentation is given as of the date hereof and is based upon the opinions and estimates of management and information available to management as at the date hereof. SPC disclaims any intention or obligation to update or revise any forward-looking information, future events or otherwise, except as required by law.

This Presentation has been completed by SPC Nickel. Certain corporate projects referred to herein are subject to agreements with third parties who have not prepared, reviewed or approved this Presentation. The Presentation is not intended to reflect the actual plans or exploration and development programs contemplated for such projects.

Any forward-looking statement speaks only as of the date on which it is made and, except as may be required by applicable securities laws, SPC disclaims any intent or obligation to update any forward-looking statement, whether as a result of new information, future events or results or otherwise. Although SPC believes that the assumptions inherent in the forward-looking statements are reasonable, forward-looking statements are not guarantees of future performance and accordingly undue reliance should not be put on such statements due to the inherent uncertainty therein.

National Instrument 43-101 - Standards of Disclosure for Mineral Projects

Unless otherwise indicated, the Company has prepared certain technical information in this presentation ("Technical Information") based on information contained in the technical report concerning the Lockerby East Property entitled " Mineral Resource Estimate for the Lockerby East Ni-Cu-PGE Property, Sudbury, Ontario Canada" prepared by SGS Geological Services with an effective date of December 4, 2023 (the "Technical Report"), which is available under SPC Nickel Corp's profile on SEDAR at www.sedar.com. The Technical Report was prepared by or under the supervision of a qualified person (a "Qualified Person") as defined in National Instrument 43-101 - Standards of Disclosure for Mineral Projects of the Canadian Securities Administrators ("NI 43-101"). For readers to fully understand the information. Readers are advised that mineral resources that are not mineral reserves do not have demonstrated economic viability. The Technical Report is intended to be read as a whole, and sections should not be read or relied upon out of context. The Technical Information is subject to the assumptions and qualifications contained in the Technical Report. All maps and diagrams are for illustrative purposes only and not to scale.

The scientific and technical information contained in this Presentation has been reviewed by Grant Mourre, P. Geo, (Chief Executive Officer) and a Qualified Person within the meaning of National Instrument 43-101.

Resource Estimates: This presentation may use the terms "measured", "indicated" and "inferred" resources. We advise U.S. investors that while these terms are recognized and required by Canadian regulations, the U.S. Securities and Exchange Commission does not recognize such terms. U.S. investors are cautioned not to assume that any part or all mineral deposits in these categories will ever be converted into reserves. In addition, "inferred" resources have a great amount of uncertainty as to their existence, and great uncertainty as to their economic and legal feasibility. It cannot be assumed that all or any part of inferred mineral resources will ever be upgraded to a higher category. U.S. investors are cautioned not to assume that any part or all inferred mineral resource exists or is economically or legally mineable. NI 43-101 is a rule developed by the Canadian Securities Administrators, which established standards for all public disclosure an issuer makes of scientific and technical information concerning mineral projects. The resource estimates contained in this presentation have been prepared in accordance with NI 43-101 and the Canadian Institute of Mining, Metallurgy and Petroleum Classification System.

Nickel Equivalent (NiEq) Calculation: NiEq cutoff grades consider metal prices of \$9.50/lb Ni, \$3.50/lb Cu, \$22.00/lb Co, \$1000/oz Pt, \$1,800/oz Pd and \$1,700/oz Au and consider metal recoveries of 90% for Ni, 90% for Cu, 56% for Co, 69% for Pt, 68% for Pd and 68% for Au. NiEq grades are calculated using the formula: Ni (%) + [Cu (%) * 0.369] + [Co (%) * 2.318] + [Pt / 31.1 * 4.779] + [Pd / 31.1 * 8.602] + [Au / 31.1 * 8.124] and consider metal prices as stated above.

Investment Highlights Path to Success



¢	Opportunity	Focused on the Exploration and Development of its high-quality North American based Ni-Cu-PGM assets; from past producers with resources to district scale greenfield opportunities
23Mt	Near Term Cash Flow Potential	Maiden Mineral Resource Estimate at West Graham of ~283 Mlbs NiEq amenable to low-cost open-pit mining methods while retaining impressive exploration expansion potential
	Scale Fundamentals	Agreement with Vale Canada significantly increases the resource potential at West Graham and provides a clear catalyst for growth
0-0	Location & Infrastructure	The world-class Sudbury Mining District is in close proximity to advanced transportation, power, processing, smelting and refining assets
.ile	District-Scale Exploration Upside	Muskox Project (650 km²) represents one of best district-scale greenfield Ni-Cu-PGM opportunities in North America; shares similarities with Voisey's Bay, Norilsk & Sudbury
	Focused Team	Skilled, Diverse Management team with a proven track record of success in Nickel and Sudbury Basin

The Big Picture **District-Scale Portfolio in Prolific Regions**

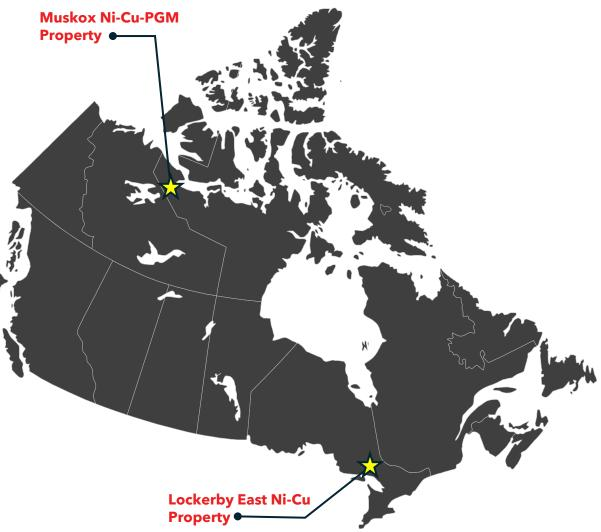


LOCKERBY EAST PROPERTY, Sudbury, ON, Canada

- West Graham Deposit: large tonnage open-pit in Sudbury Basin
- Indicated Open-pit resources of 19.3 Mt at 0.42% Ni, 0.28% Cu
- Inferred Open-pit resource of 3.3 Mt at 0.37% Ni, 0.28% Cu
- **Out-of-Pit** underground resource
- Indicated UG resources of 3.2 Mt at 0.63% Ni, 0.47% Cu
- Inferred UG resource of 3.9 Mt at 0.69% Ni, 0.43% Cu
- Blue sky potential of the past producing high-grade LKE Deposit

MUSKOX PROPERTY, Nunavut, Canada

- District-scale Ni-Cu-PGM opportunity located Canada's Far North
- Recent consolidation gives SPC control of over 650 km² of the Muskox Intrusion
- Numerous similarities to many of world's largest nickel mining camps: Norilsk, Sudbury, Voisey's Bay
- Historic drilling hints at the potential of the project
 - 13.75m @ 2.21% Ni and 5.04% Cu from 98.12m¹



¹Page, J.W., Culbert, R.R., and Martin, L.S. 1988. Geochemical, geophysical and diamond drill reports on the Muskox property, NWT. Equinox Resources Ltd., DIAND Assessment Report 082562,56 p., 8 data Appendices

Lockerby East Property **Production & Growth Potential in a Tier 1 Camp**

Low Cost Open-Pit Attractive Starter Pit Production Potential for bulk-tonnage, open-Potential for higher-grade starter pit methods pit above 200m Ore zone averages 35m thick (10 4-10Mt range story building) and up to 60m Low strip ratio (<3:1) Consistent grade distribution Favorable ore geometry with a 20 deg dip across deposit Location & Infrastructure Located in the World-class Sudbury Mining Camp Trucking distance to existing mills with capacity Major infrastructure in place • 150 years of mining history

Maiden Mineral Resource

- 19.3Mt @ 0.57% NiEq (Ind) and 3.3Mt @ 0.53% Ni (Inf) - 'In-Pit'
- 3.2Mt @ 0.92% NiEq (Ind) and 3.9Mt @ 0.97% Ni (Inf) -'Out-of-Pit'
- Total MRE contains 461.0 Mlbs NiEq

Economic Path to

Exploration Upside

Potential for a low-cost open-pit mine

Production

- Targeting a very low CapEx <\$30M
- Toll Milling, contract mining
- Positive cash flow generation

Potential to increase the grade of the Open-pit Resource with infill drilling

thick

- High-grade LKE Deposit remains open at depth for 1,000m
- Numerous untested EM targets

SPC Nickel Corp. TSX-V:SPC www.spcnickel.com

- Potential for low-cost, low-CapEx, low operating costs
- Shortened path to production and free cash flow
- No significant infrastructure

Sudbury's Next Mine? Accelerated Path to Cash Flow



ASSET CONSOLIDATION

JANUARY 2023: Agreement with Vale Canada signed

Consolidation of assets significantly increased resource potential via combining West Graham & Crean Hill 3 assets

 Agreement optimizes synergies during the exploration, development and production stages of the Project

Extensive exploration program

- Drilled 14,180m over 67 holes
- Geophysics EM survey

CONCEPT

Surficial work

RESOURCE DEFINTION

OCTOBER 2023: Resource definition drill program completed successfully

Confirmed extension of historic West Graham mineral resource across Crean Hill 3 Property

- Tested property for zones of highergrade mineralization
- Connected known surface mineralization with the subsurface mineral resource
- Open for expansion at depth; significant scope for exploration upside

FEASIBILITY

RESOURCE

CASH GENERATIVE ASSET

JANUARY 2024: Maiden Mineral Resource Estimate confirmed

Economic path to production

- Open-pit, near surface resource
- High-grade starter pit
- Low cost, low capex
- Near term cash flow generation

Development optionality

DEVELOPMENT

- Partner with local/international player
- Contract mining/toll milling
- Strategic investment via industry or private capital

DISCOVERY

PRODUCTION

Sudbury Mining District **130 Years of Continuous Production**



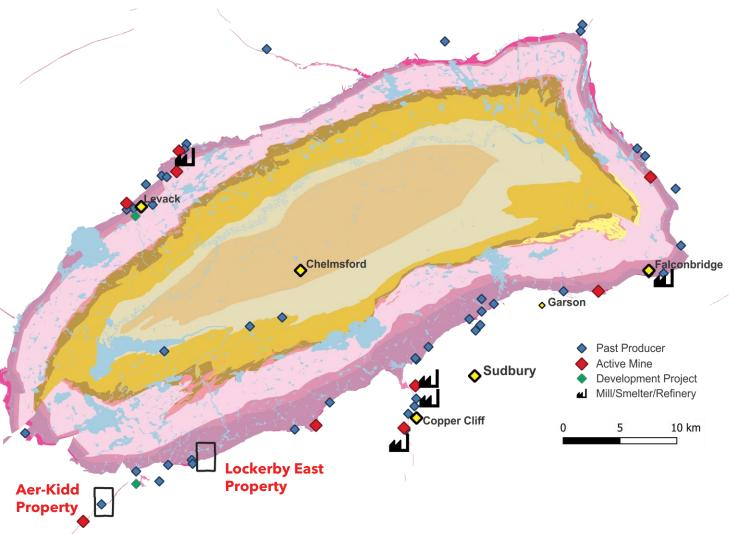
Unique Geological History: Sudbury represents the eroded remains of a 1.85-billion-year-old impact crater.

History of Mining: Since late 1880's, 77 mines have produced over 1.8 billion tons of ore worth an estimated \$330 billion using current metals prices¹.

Active Camp: Nine mines currently in production operated by Vale, Glencore and KGHM. Two mines in development.

Excellent Infrastructure: Well-developed infrastructure including a network of roads, railways and electrical grid

Processing, Smelting and Refining: Region hosts two mills, two smelters and one Nickel refinery (Vale & Glencore)



1. Natural Resources Canada and Ontario Geological Survey 2015. Discovery Site of Sudbury Mining Camp, Greater Sudbury: Birthplace of a world-famous mining district; GeoTours Northern Ontario series.

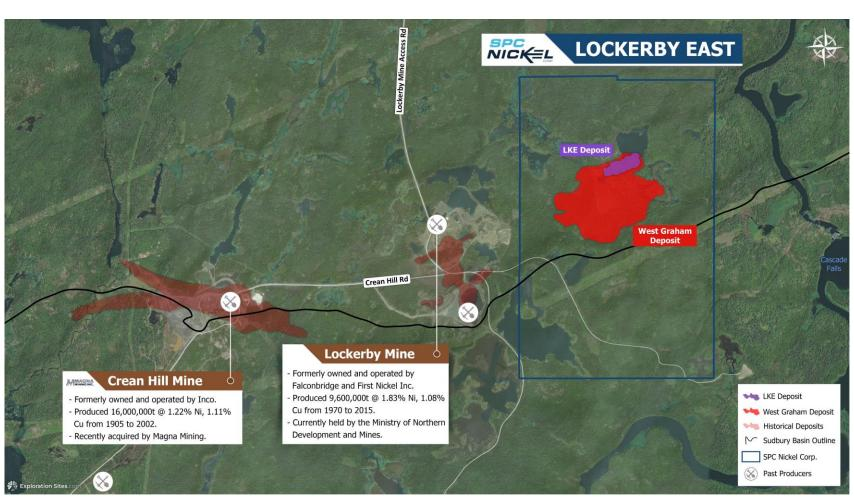
Lockerby East Property Growth Opportunity in a Mature Camp



- Comprised of large West Graham
 Deposit and the past producing LKE
 Deposit
- Adjacent to past producing Lockerby Mine (Falconbridge/First Nickel), and Ellen Pit (Inco)
- Magna Mining currently advancing Crean Hill Mine along same trend
- Close proximity to existing infrastructure (Road, Hydro)



Current resources along trend¹



1. Historic Production and current resources are sourced from publicly available data.

Lockerby East Property A Tale of Two Deposits

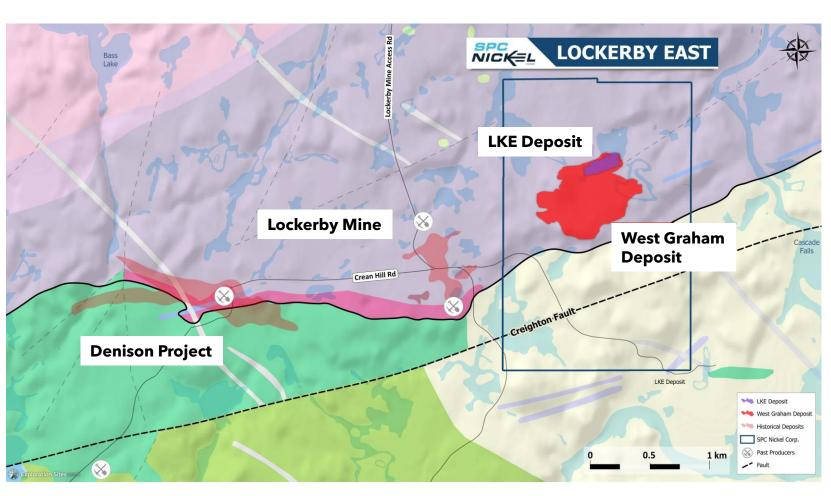
 Property hosts both the West Graham and LKE deposits

West Graham Deposit

- Characterized by a broad zone of high-tenor blebby Ni-Cu sulphides (0.3-0.7% NiEq) with a well-developed higher-grade core (>0.7% NiEq)
- Localized pods of high-grade massive Ni-Cu sulphide mineralization

LKE Deposit

- Previously mined (u/g) in the 90's by Falconbridge
- Lens of high-grade, high Ni tenor massive sulphide at the SIC contact and as veins remobilized into the adjacent footwall
- Surrounded by a lower-grade halo of mineralization





West Graham Project 2023 Drill Program

The West Graham drill program achieved all its goals

- Confirmed extension of the historical West Graham mineral resource across the adjacent Crean Hill 3 Property
- Discovered zones of higher-grade mineralization,
- Connected the known surface mineralization with the historical mineral resource
- 67 holes drilled totaling **14,180m** (Avg 210m in length)
- All but one hole intersected mineralization
- 70% of the holes returned assay values equal or better than the historic WG MRE
- Drilling returned thick intervals of 'West Graham' style mineralization and identified new zones of high-grade massive sulphide mineralization
- Drilling highlights the continuity in the thickness and grade across the deposit
- Results demonstrate potential for future development to be amenable to open-pit mining methods



HOLE ID	From (m)	To (m)	Length (m) ¹	Ni Eq (%) ²	Ni (%)	Cu (%)	Co (%)	Pt (g/t)	Pd (g/t)	Au (g/t)	Ag (g/t)
WG-23-025	20.00	67.00	47.00	0.74	0.56	0.30	0.02	0.05	0.02	0.02	1.85
including	42.00	65.00	23.00	0.96	0.72	0.42	0.02	0.08	0.03	0.03	2.73
WG-23-026	106.00	186.90	80.90	0.64	0.49	0.25	0.02	0.05	0.02	0.02	1.29
including	170.00	177.90	7.90	2.93	2.48	0.64	0.08	0.15	0.04	0.02	1.82
WG-23-042	286.00	306.00	20.00	2.00	1.71	0.46	0.05	0.17	0.06	0.06	2.61
including	286.90	291.70	4.80	3.43	3.15	0.21	0.09	0.15	0.11	0.02	0.95
WG-23-047	221.00	271.00	50.00	0.91	0.70	0.32	0.02	0.14	0.03	0.04	1.57
including	245.00	263.00	18.00	1.58	1.27	0.47	0.04	0.20	0.05	0.04	2.16
WG-23-063	2.00	61.00	59.00	0.93	0.71	0.38	0.02	0.06	0.02	0.02	1.94
including	12.00	29.00	17.00	1.32	1.01	0.53	0.04	0.06	0.03	0.02	2.39
WG-23-083	2.35	52.00	49.65	0.75	0.60	0.22	0.02	0.05	0.02	0.01	0.94
including	12.70	18.20	5.50	1.47	1.26	0.20	0.05	0.02	0.02	0.00	0.82

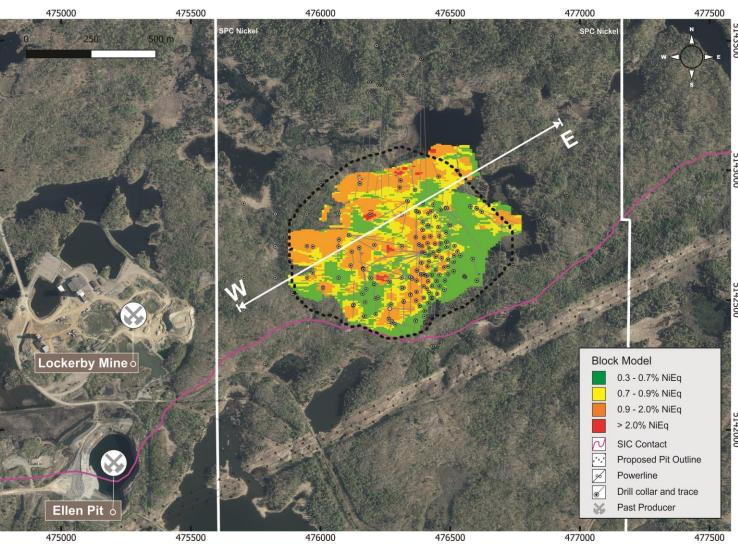
Notes

- 1. Length refers to downhole length.
- 2. NiEq grades are calculated using this formula: Ni (%) + [Cu (%) * 0.369] + [Co (%) * 2.318] + [Pt / 31.1 * 4.779] + [Pd / 31.1 * 8.602] + [Au / 31.1 * 8.124].

West Graham Project Maiden Mineral Resource Estimate

SPC NICKEL

- Completed by SGS Geological Services
- Based on SPC's 2022 and 2023 drilling as well as historical drilling completed by Falconbridge, First Nickel and Inco
- West Graham MRE includes an 'in-pit' and 'out-ofpit' resource
- In-pit Resource based on a 0.3% NiEq cutoff
- Out-of-Pit Resource based on a 0.7% NiEq cutoff
- MRE comes to surface
- Large pit measuring 775m in diameter and extending to depth of 435m
- Higher-grade starter pit (low strip ratio) down to a depth of 200m



West Graham Resource Large Open-pit Resource

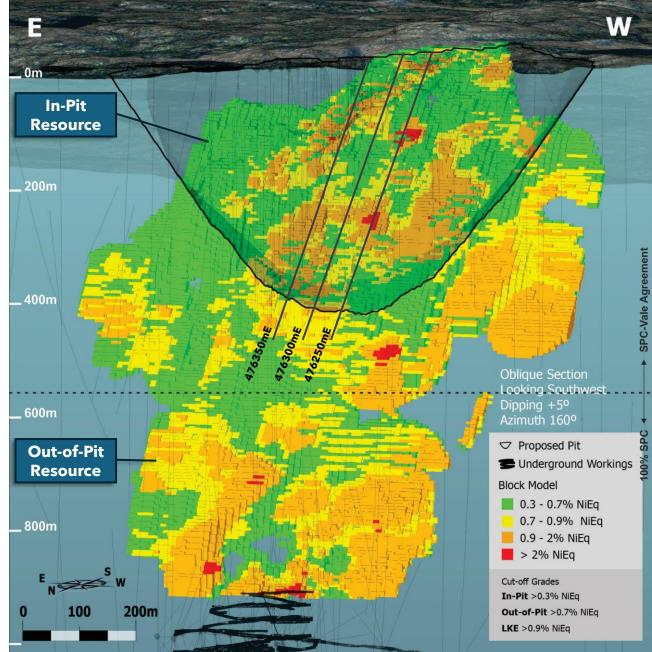
- Mineralization extends from surface down to 900m vertical.
- Large 'In-Pit' and 'Out-of-Pit' Resource.
- Potential for a higher-grade starter pit (above 200m) with a low strip ratio.
- Potential to expand the 'higher-grade' (>0.7% NiEq) areas of the 'In-Pit' Resource with additional drilling.
- Potential to expand the grade and tonnes of the 'Out-of-Pit' resource with additional drilling.
- Below 550m vertical is 100% owned by SPC and not subject to the SPC-Vale Option Agreement.

WEST GRAHAM MINERAL RESOURCE ESTIMATE (MRE), DECEMBER 2023

	_												
		Nickel	Copper	Cobalt	Platinum	Palladium	Gold	NiEq ¹					
Category	Tonnes	Grade	Grade	Grade	Grade	Grade	Grade	Grade					
		(%)	(%)	(%)	(g/t)	(g/t)	(g/t)	(%)					
WEST GRAHAM 'IN-PIT' RESOURCE													
Indicated (0.3% NiEq cutoff)	19,326,000	0.42	0.28	0.01	0.06	0.02	0.02	0.57					
Inferred (0.3% NiEq cutoff)	3,283,000	0.37	0.28	0.01	0.10	0.03	0.03	0.53					
	WEST GRAHAM 'OUT-OF-PIT' RESOURCE												
Indicated (0.7% NiEq cutoff)	3,238,000	0.63	0.47	0.02	0.24	0.06	0.07	0.92					
Inferred (0.7% NiEq cutoff)	3,867,000	0.69	0.43	0.03	0.22	0.06	0.06	0.97					
Notoo													

Notes:


1. NiEq grades are calculated using this formula: Ni (%) + [Cu (%) * 0.369] + [Co (%) * 2.318] + [Pt / 31.1 * 4.779] + [Pd / 31.1 * 8.602] + [Au / 31.1 * 8.124].

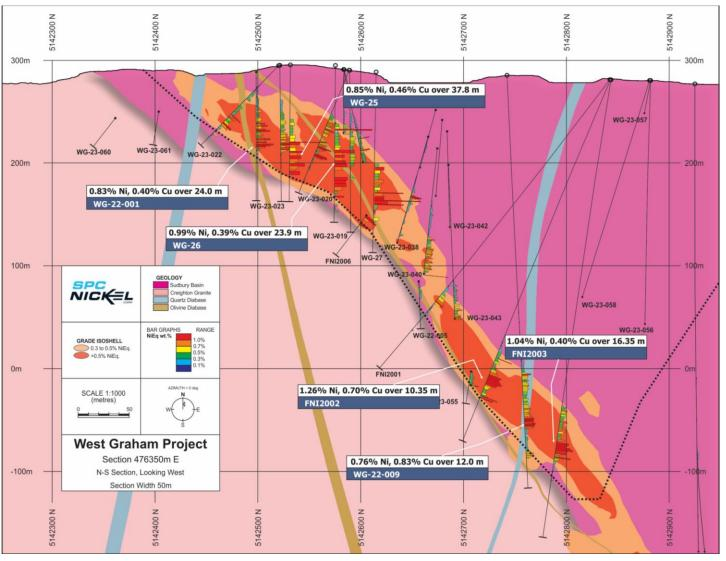


SPC Nickel Corp. TSX-V:SPC | www.spcnickel.com

West Graham Project Section 476350m E

- Continuous sheet of Ni-Cu mineralization extending from surface down to a depth of 435m
- Zone averages 35m thick: Equivalent to a 10-story building
- Locally high-grade (>0.7% NiEq) sections up to 60m thick
- Zones of semi- to massive sulphide mineralization.
- Two laterally extensive lenses of higher-grade mineralization
- Deposit flattens from 45 deg at depth to 20 deg at surface



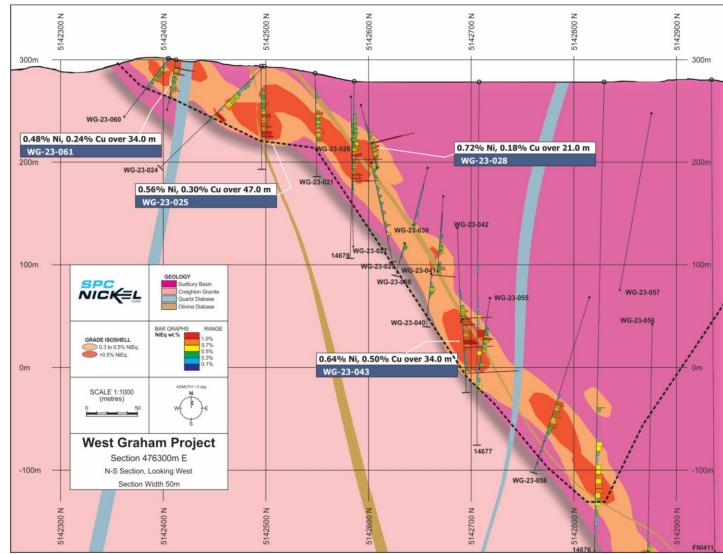




West Graham Project Section 476300m E

- Continuous sheet of Ni-Cu mineralization extending from surface down to a depth of 435m
- Zone averages 35m thick: Equivalent to a 10-story building.
- Locally high-grade (>0.7% NiEq) sections up to 60m thick
- Zones of semi- to massive sulphide mineralization.
- Two laterally extensive lenses of higher-grade mineralization
- Deposit flattens from 45 deg at depth to 20 deg at surface.



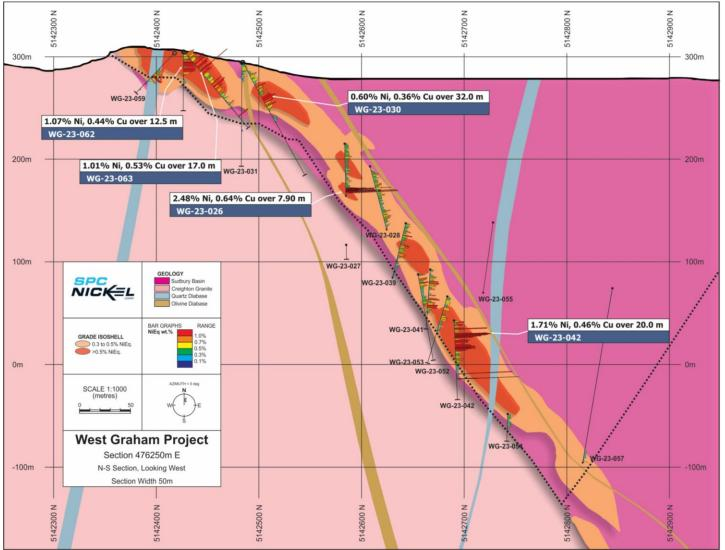


West Graham Project Section 476250m E

- Continuous sheet of Ni-Cu mineralization extending from surface down to a depth of 435m
- Zone averages 35m thick: Equivalent to a 10-story building
- Locally high-grade (>0.7% NiEq) sections up to 60m thick
- Zones of semi- to massive sulphide mineralization
- Two laterally extensive lenses of higher-grade mineralization
- Deposit flattens from 45 deg at depth to 20 deg at surface.







West Graham to LKE Deposit Large Mineralized System

General

- Mineralized system extending over a distance of 1,350m
- Grade, Ni tenor and PGM content increases with depth
- Transition to more massive sulphide dominated mineralization with depth
- Higher-grade zones related to the shape of the SIC contact

LKE Deposit

- Lens of high-grade, high Ni tenor massive sulphide at the SIC contact and as veins remobilized into the adjacent footwall
- Surrounded by a lower grade halo of mineralization
- Significantly higher PGM grades compared to West Graham Deposit
- Previous drilling by First Nickel returned 5.60% Ni, 1.26% Cu, 0.80 g/t PGM over 10.0m² (Ni tenor of 9.0%)

DECOURCE ECTIMATE (MADE) DECEMPED 202

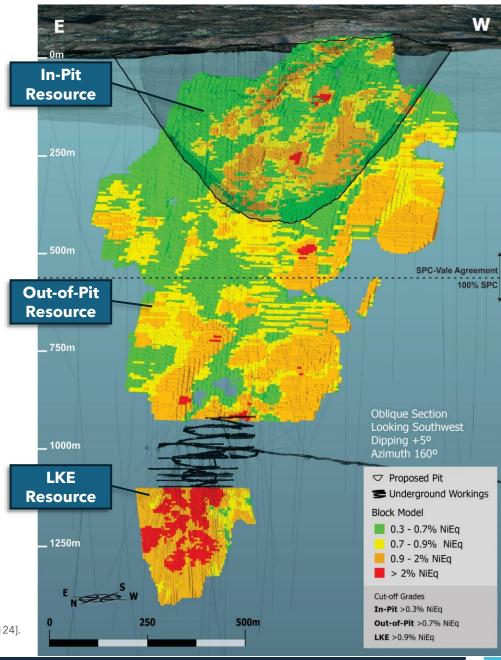
Open down-dip for 1,000m

LKE MINERAL RESOURCE ESTIMATE (MRE), DECEMBER 2023												
		Nickel	Copper	Cobalt	Platinum	Palladium	Gold	NiEq ¹				
Category	Tonnes	Grade (%)	Grade (%)	Grade (%)	Grade (g/t)	Grade (g/t)	Grade (g/t)	Grade (%)				
LKE UNDERGROUND RESOURCE												
Indicated (0.9% NiEq cutoff)	665,000	1.17	0.54	0.02	0.49	0.24	0.09	1.59				
Inferred (0.9% NiEq cutoff)	124,000	0.99	0.42	0.02	0.57	0.36	0.07	1.39				

Notes:

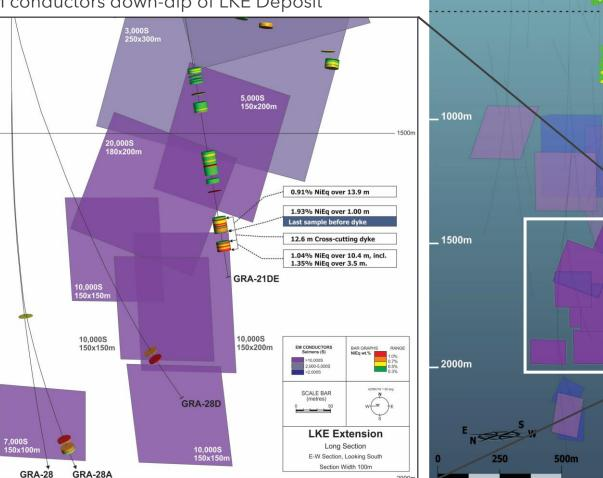
1. NiEq grades are calculated using this formula: Ni (%) + [Cu (%) * 0.369] + [Co (%) * 2.318] + [Pt / 31.1 * 4.779] + [Pd / 31.1 * 8.602] + [Au / 31.1 * 8.124].

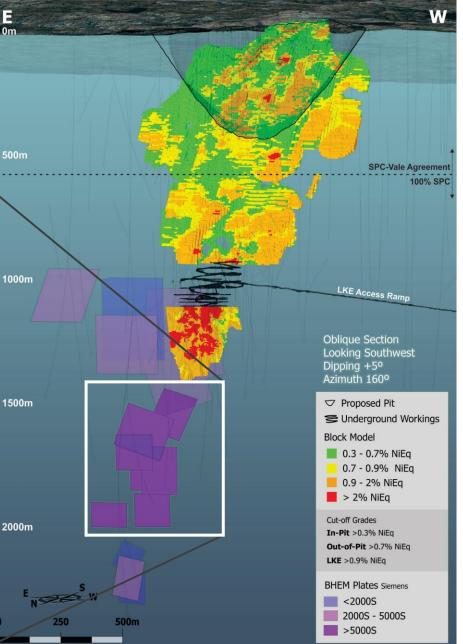
2. News Release, First Nickel Inc, February 7, 2006.



LKE Deposit Blue Sky Exploration Potential

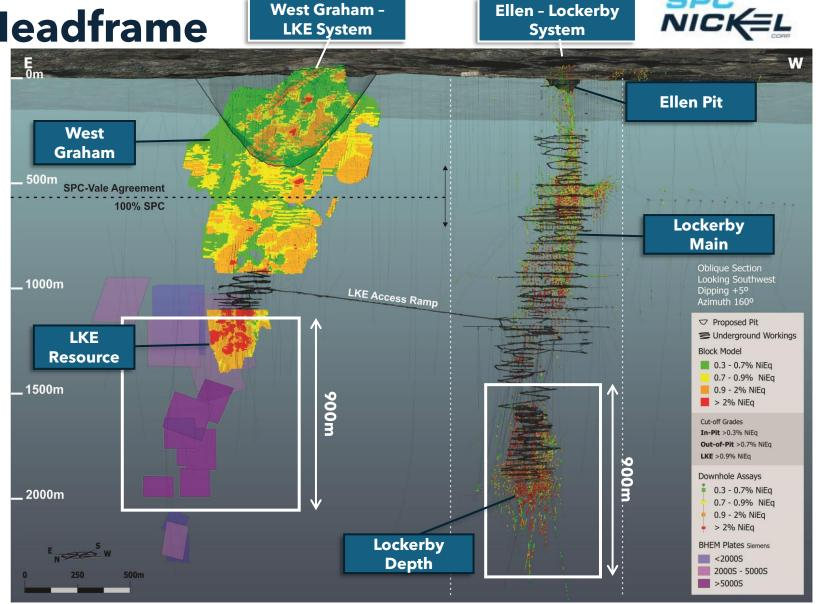
- LKE Deposit remains open at depth
- 1,000m trend of high conductivity EM conductors down-dip of LKE Deposit
- Minimal previous drilling by Falconbridge in 1980s
- Historical holes peripheral to the high-conductivity EM target encountered narrow zones of highgrade, very high Ni tenor massive sulphide that hints at the potential of the area.
 - 1.57% Ni, 0.78% Cu (**12.3%** Ni Tenor) over 1.0m
 - 2.80% Ni, 0.86% Cu (9.5% Ni Tenor) over 0.65m
- 200m by 700m area with EM conductors >10,000S
- Similar geological environment as the adjacent Lockerby Mine – Depth Zone





Lockerby East Property In the Shadow of a Headframe

- Higher grade mineralization is concentrated in flexures (folds) of the SIC contact
- The West Graham-LKE System has similar depth extents and morphology as the large, well mineralized Ellen-Lockerby System
- Total Lockerby Mine + Ellen Pit: (Estimated) 11Mt @ ≈1.6% Ni, ≈1.0% Cu (Production + Reserves + Resources)¹
- Lockerby Depth: 5-6Mt @ ≈2.0% Ni, ≈1.0% Cu (Production + Reserves + Resources)¹
- Ellen Pit: (Estimated) 1.8Mt @ ≈1.0% Ni, ≈0.6% Cu (Production + Reserves + Resources)¹



Notes

Historical estimates are based on available public data. The Company considers the historic mineral estimates to be relevant to an understanding of the Lockerby East Property but has not done any work to validate the estimates.

West Graham Deposit 2024 Work Plan

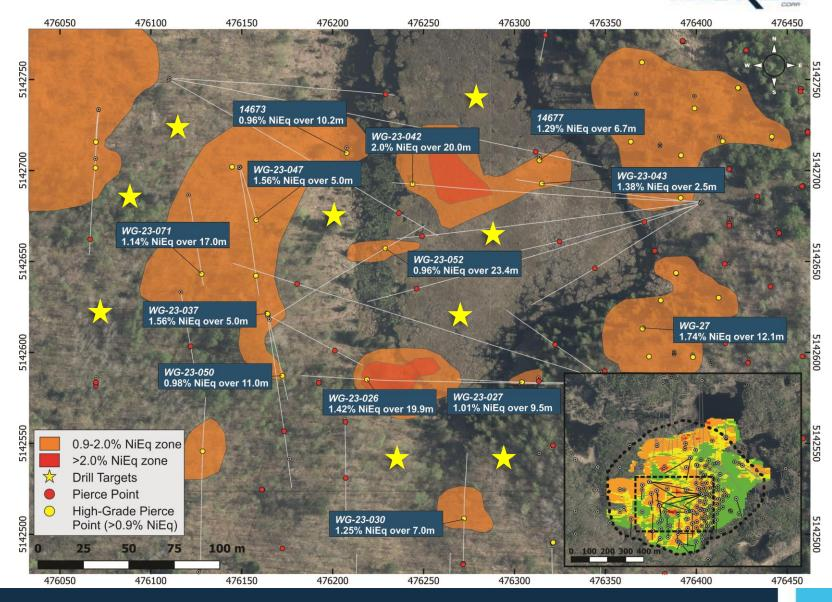
Continue to advance project towards earn-in

Drill Program (~5,000m)

- Infill drilling around higher-grade intercepts improve overall grade of resource
- Prioritize area within the proposed starter pit
- Convert Inferred resource to Indicated
- Test high-priority geophysical conductor associated with the 'Out-of-Pit' Resource

Studies:

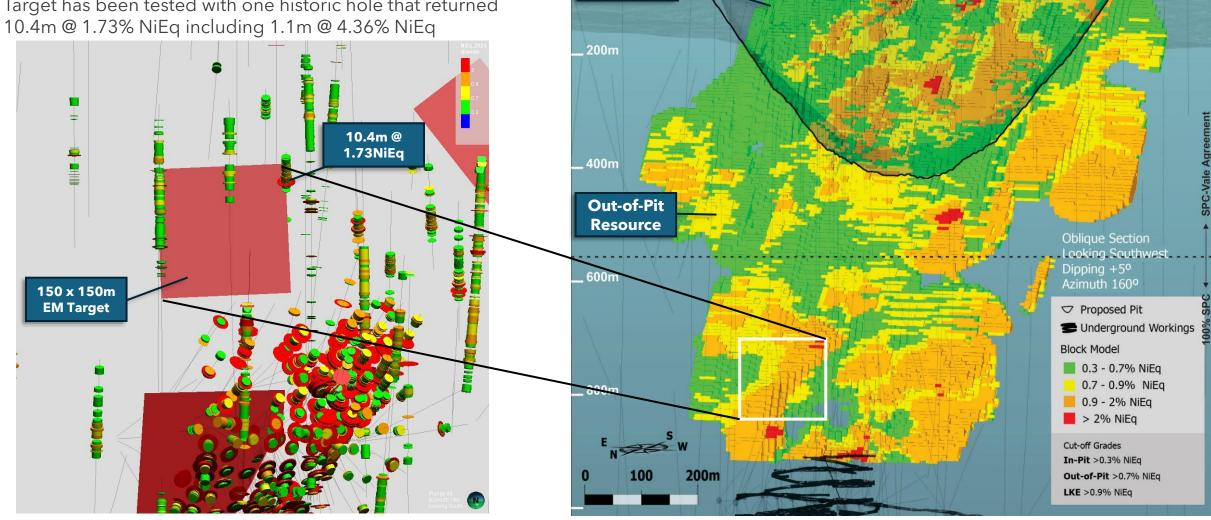
- Metallurgical testing
- Geotechnical study
- Continue baseline water sampling
- Begin environmental assessment work
- Continue ore sorting study





West Graham Resource **Exploration Potential**

- Untested EM conductor measuring 150m by 150m (1,000S)
- Target has been tested with one historic hole that returned



Notes:

0m

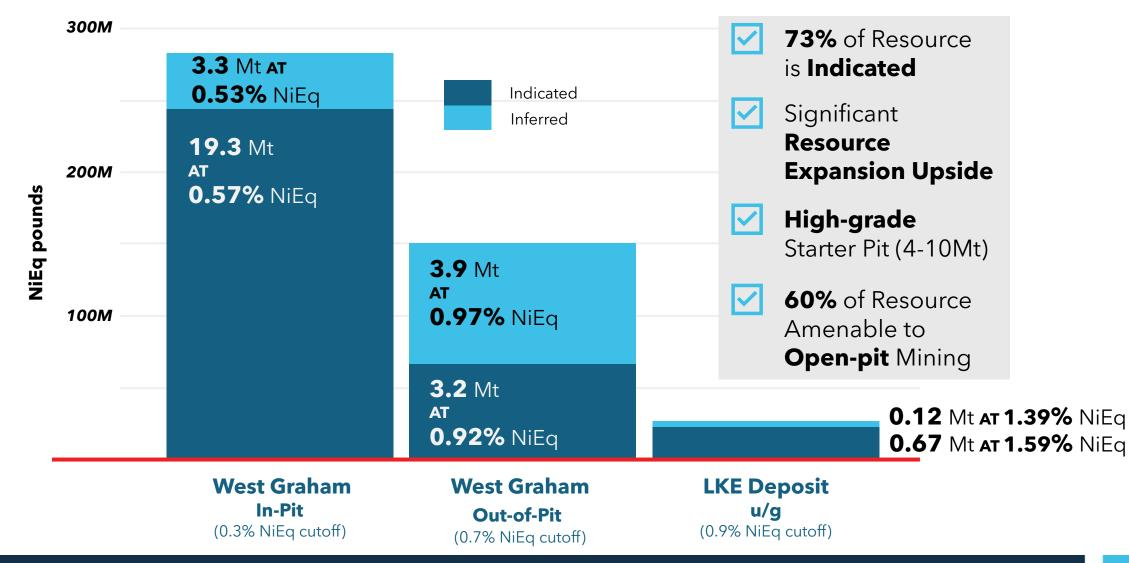
In-Pit

Resource

W

Resource Highlights Maiden Mineral Resource Estimate





Lockerby East Property Strategy and Advantages



Robust West Graham MRE



283.1 Mlbs NiEq 'In-Pit' 150.8 Mlbs NiEq "Out-of-Pit' Potential for growth expansion

Focus on Starter Pit (4-10 Mt)

Low Strip Ratio (<3:1) Low operating costs Reduced complexity, time and cost of PFS, FS and permitting

Cash-Flow Generating Asset

Financeable Low Capex <C\$30M Contract Mining, Toll Milling





LKE Exploration Potential

Blue sky potential for high-grade Ni-Cu mineralization Several untested EM conductors Ni-PGM grades increase with depth



World Class Infrastructure

Mills, Smelters in trucking distance Road access, power grid Mining hub for services, innovation and technology



Proven Team, Proven Track Record

Project implementation & execution

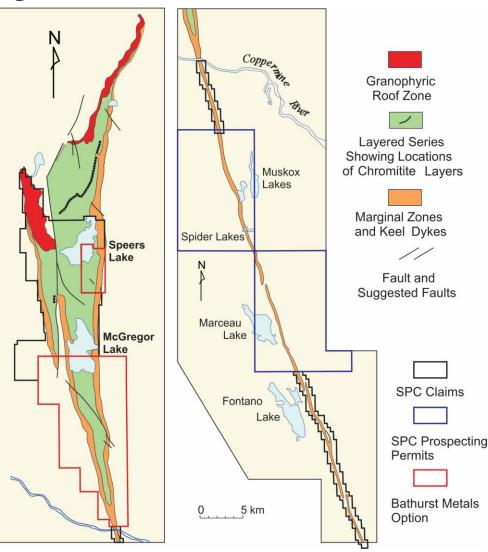
Muskox Property District Scale Ni-Cu-PGM Opportunity



Background

- SPC controls over 650 km² of ground in Nunavut
- Approximately 125 km long, and ranges from 200-600m wide in the feeder dyke to 11 km wide in the main body of the intrusion
- Discovered by Inco in the 1950's
- Similar geological environment as many of the world's largest nickel districts (Norilsk, Sudbury, Voisey's Bay)
- Represents the plumbing system for one of the largest 'Large Igneous Provinces' on the planet (Mackenzie Event)

Historic Drill hole Intersections												
Hole	From Metres	To Metres	Length Metres	Nickel Grade (%)	Copper Grade (%)	Pt+Pd+Au Grade (g/t)	NiEq ¹ Grade (%)					
15808 Inco	144.5	157.0	12.50	1.75	3.79	NR	3.15					
EQ87-05	98.12	111.86	13.74	2.21	5.04	NR	4.07					
MU-003	99.7	109.0	9.30	2.11	3.91	6.71	3.55					
SM07MZ-01	101.0	108.5	7.50	2.76	6.74	9.06	5.25					

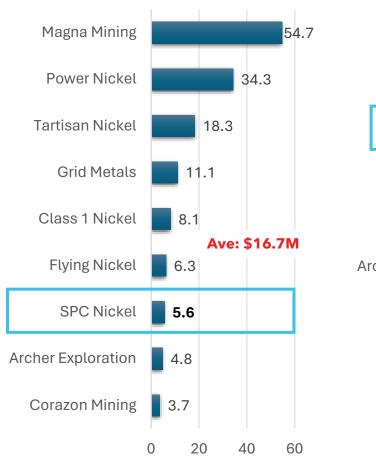




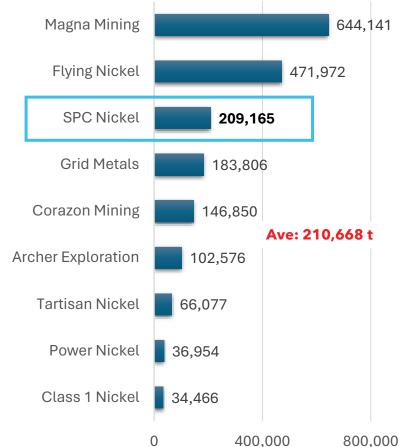
Lockerby East Property An Undervalued Premium Asset



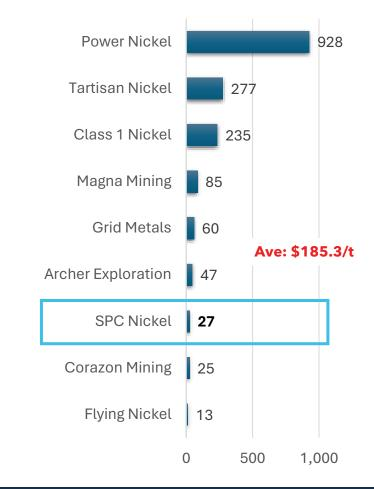
EV (\$M)



NiEq (tonnes)



EV/NiEq (\$/t)



Outstanding 152,569,626

 Options
 10,340,000

 Warrants
 1,039,180

 Fully Diluted
 163,948,806

 Cash (Nov 2023)
 \$1.2M

SHARE STRUCTURE

Share Price (Jan 2024)

Market Capitalization

SPC Nickel Corp. TSX-V:SPC

www.spcnickel.com

\$0.05

\$8.0M

1. Options include 1,100,000 RSUs & DSUs

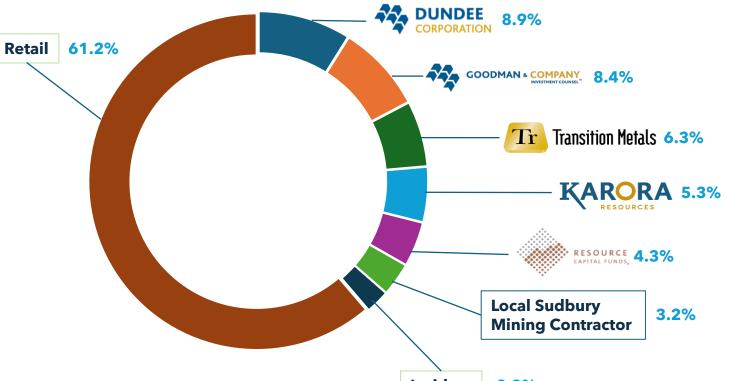
2. Warrants weighted average exercise price = \$0.11

		Mining Contrac
	Insiders	2.3%
JUNE 2023 FII	NANCING	
\$1,788,146 Flow-thr	ough @ \$0. '	105

\$475,730 Common-shares @ \$0.09



25



Committed Partners Capital Structure

Management & Directors Technical Team, Decades of Leadership



Grant Mourre - President, CEO & Director	Professional geologist with 25+ years of experience in the mining industry. In-depth knowledge of magmatic nickel deposits, particularly in the Sudbury Basin. Co-recipient of the Bernie Schneiders Discovery of the Year for Northwestern Ontario (2013).
Guy Mahaffy - CFO	25+ years in CFO, Corporate Secretary and/or Board member roles of public companies on both the Toronto Stock Exchange and the TSX Venture Exchange. Chartered Accountant, Chartered Professional Accountant, Certified Public Accountant (Illinois) and Chartered Financial Analyst.
Scott McLean - Executive Director	Professional geologist with 30+ years of exploration and management experience, including 23 years at Falconbridge where he was credited with the discovery of the Nickel Rim South Mine in Sudbury, Ontario. For his role in that discovery, Mr. McLean was awarded Prospector of the Year in 2004 by the Prospectors and Developers Association of Canada.
William Shaver - Director	COO McEwan Mining, seasoned mining executive with 50+ years of management and experience in all facets of mine design, construction and operations. In 1980, Mr. Shaver founded Dynatec, now one of the leading contracting and miner operating groups in North America. He was named Ernst & Young Entrepreneur of the year in 2013 for his dedication to advancing mining innovation.
Alistair Ross - Director	Former CEO Rockcliff Minerals, Head of Canadian Mines and Mills for Vale, and President of Lonmin, 40+ years of experience in Mining and Metallurgical Operations in both South Africa and North America. Involved in major capital developments including new mine and mill construction and commissioning, plant expansion and modernization.
Olav Langelaar - Director	20+ years of Canadian capital markets and mining expertise. Managing Director of MINCAP Merchant Partners and P2 Gold. Former Managing Partner of Dundee Goodman Merchant Partners; senior management roles with Ospraie Gold, Amerigo Resources, Placer Dome, Cameco, Cominco (Teck), and Agrium (Nutrien).
Alger St. Jean - Director	Professional geologist with 25+ years of experience, with a primary focus on nickel and gold in Quebec and Ontario. Chief Operating Officer at Dumont Nickel, Chief Geoscientist at Orford Mining, Director, Kharrouba Copper Company. Former roles include senior positions at RNC Resources (Karora Minerals), and Xstrata Nickel (Falconbridge).
Brian Montgomery - Director	Recognized for his expertise in all aspects of mining, corporate, real estate and business law, Mr. Montgomery is Counsel at MLA Law in the Business Law Group. He is also a former partner and head of the Commercial and Corporate Group at Weaver, Simmons LLP.

Thank You

Grant Mourre, President & CEO

For more information contact me at:



gmourre@spcnickel.com



+1-705-929-8694 (Canada)



Corporate Presentation | Q1 2024

TSX-V: SPC

Crean Hill 3 Vale Agreement Terms



- Cooperation Agreement between SPC Nickel Corp. and Vale Canada Limited signed January 30th, 2023
- Non-dilutive acquisition for the company, no cash or equity on signing
- 2/3 of the West Graham Resource is hosted on the Crean Hill 3 Property

To earn an 100% Interest, SPC must:

- Delivery of a Feasibility Study for the combined Project by the deadline of June 30, 2026 (2-year extension available)
- Pay to \$1.0M (CDN) in cash at Feasibility Study deadline

Rights and Royalties Extended to Vale

- Vale will receive a 37% Net Profits Interest (NPI) in the West Graham Deposit down to a vertical depth of 550m
- NPI will be triggered after the project has returned positive NPV plus an 8% return on investment.
- 1% NSR on the combined Project
- Vale will retain a Right of First Refusal (ROFR) on the metal units.

Notes

Historical estimates are based on available public data. The Company considers the historic mineral estimates to be relevant to an understanding of the Lockerby East Property but has not done any work to validate the estimates.

Compelling Value Based on Resource Maiden Mineral Resource Estimate



MINERAL RESOURCE ESTIMATE (MRE), DECEMBER 2023																
		Ni	Nickel		Copper		Cobalt		Platinum		Palladium		Gold		NiEq	
Category	Tonnes	Grade (%)	lbs (millions)	Grade (%)	lbs (millions)	Grade (%)	lbs (millions)	Grade (g/t)	ozs (000's)	Grade (g/t)	ozs (000's)	Grade (g/t)	ozs (000's)	Grade (%)	lbs (millions)	
WEST GRAHAM 'IN-PIT' RESOURCE																
Indicated (0.3% NiEq cutoff)	19,326,000	0.42	179.1	0.28	121.0	0.01	5.1	0.06	39.0	0.02	12.0	0.02	15.0	0.57	244.6	
Inferred (0.3% NiEq cutoff)	3,283,000	0.37	26.7	0.28	20.6	0.01	0.8	0.10	10.0	0.03	3.0	0.03	3.0	0.53	38.5	
		Ni	Nickel		oper	Со	balt	Plati	inum	Palla	dium	G	old	NiEq		
Category	Tonnes	Grade (%)	lbs (millions)	Grade (%)	lbs (millions)	Grade (%)	lbs (millions)	Grade (g/t)	ozs (000's)	Grade (g/t)	ozs (000's)	Grade (g/t)	ozs (000's)	Grade (%)	lbs (millions)	
					WEST	T GRAHAM	'OUT-OF-P	IT' RESOUP	RCE							
Indicated (0.7% NiEq cutoff)	3,238,000	0.63	45.7	0.47	34.0	0.02	1.5	0.24	25.0	0.06	6.0	0.07	7.0	0.92	66.7	
Inferred (0.7% NiEq cutoff)	3,867,000	0.69	59.5	0.43	36.9	0.03	2.4	0.22	27.0	0.06	7.6	0.06	7.0	0.97	84.1	
	•								•		•					
		Ni	ckel	Сор	oper	Со	balt	Plati	inum	Palla	dium	G	old	Ni	Eq	
	Tonnes	Grade (%)	lbs (millions)	Grade (%)	lbs (millions)	Grade (%)	lbs (millions)	Grade (g/t)	ozs (000's)	Grade (g/t)	ozs (000's)	Grade (g/t)	ozs (000's)	Grade (%)	lbs (millions)	
						LK	E RESOURC	E								
Indicated (0.9% NiEq cutoff)	665,000	1.17	17.2	0.54	7.9	0.02	0.33	0.49	11.0	0.24	5.0	0.09	2.0	1.59	23.3	
Inferred (0.9% NiEq cutoff)	124,000	0.99	2.7	0.42	1.2	0.02	0.05	0.57	2.0	0.36	1.0	0.07	0.3	1.39	3.8	

Compelling Value Based on Resource **Mineral Resource Estimate Notes:**

NICK=L

Mineral Resource Estimate Notes:

- (1) The Mineral Resource Estimate was estimated by Allan Armitage, Ph.D., P. Geo. of SGS Geological Services and is an independent Qualified Person as defined by NI 43-101. Dr Armitage conducted a site visit to the Lockerby East Property on July 24, 2023.
- (2) The classification of the current Mineral Resource Estimates for the West Graham and LKE deposits into Indicated and Inferred is consistent with current 2014 CIM Definition Standards For Mineral Resources and Mineral Reserves.
- (3) All figures are rounded to reflect the relative accuracy of the estimate and numbers may not add due to rounding.
- (4) All mineral resources are presented undiluted and in situ, constrained by continuous 3D wireframe models (the constraining volumes), and are considered to have reasonable prospects for eventual economic extraction.
- (5) Mineral resources which are not mineral reserves do not have demonstrated economic viability. An Inferred Mineral Resource has a lower level of confidence than that applying to an Indicated Mineral Resource and must not be converted to a Mineral Reserve. It is reasonably expected that most of the Inferred Mineral Resources could be upgraded to Indicated Mineral Resources with continued exploration.
- (6) The validated database provided by SPC Nickel for the MRE's includes data for 560 surface and underground diamond drill holes and 26 surface rock channels totalling 182,936 m. The database totals 20,294 assay intervals representing 27,388 m of drilling and channeling. The database includes data for 85 drill holes completed by SPC totalling 19,393 m and including 7,093 assay samples. The average assay sample length of all drilling is 1.35 m.
- (7) The West Graham resource model is based on 256 mineralized intercepts from 236 drill holes and 17 rock channels, including mineralized intercepts from all 85 drill holes completed by SPC. The mineralized database included 7,953 assay samples, average length of 1.30 m and 7,119 1.5 m composites.
- (8) The mineral resource estimates are based on two separate three-dimensional ("3D") resource domains, constructed in GEOVIA GEMS version 6.8.3 software ("GEMS"), one for the West Graham Deposit and one for the LKE Deposit.
- (9) Grades for nickel, copper, cobalt, platinum, palladium, gold and silver were estimated were interpolated into a block model, with block dimensions of 10 (x) x 5 (y) x 5 (z) m, using 1.5 m capped composites assigned to that model. To generate grade within the blocks, the inverse distance squared (ID²) interpolation method was used. The resource estimate search parameters are based on drill hole spacing, and size, shape and orientation of the resource domain. The classification of resource into Inferred and Indicated is based primarily on drill hole spacing.
- (10) An average density value for the West Graham and LKE deposits was assigned based on a database of 7,406 mineralized samples. A value of 2.92 is used for West Graham and 3.04 for the LKE Deposit. Values ranging from 2.85 to 3.00 are used for waste. Waste densities are based on a database of 7,039 samples.

Compelling Value Based on Resource Mineral Resource Estimate Notes: Continued



Mineral Resource Estimate Notes: continued

- 11) The West Graham Deposit mineralization is considered amenable to open-pit and underground extraction and the LKE Deposit is amenable to underground extraction.
- 12) It is envisioned that parts of the West Graham Deposit may be mined using open pit mining methods. In-pit mineral resources for the West Graham Deposit are reported at a base case cutoff grade of 0.3 % NiEq within a conceptual pit shell. WhittleTM pit optimization software (GEOVIA Whittle 2022) was used for pit optimization. The results from the pit optimization are used solely for the purpose of testing the "reasonable prospects for economic extraction" by an open-pit and do not represent an attempt to estimate mineral reserves. There are no mineral reserves on the Property. The results are used as a guide to assist in the preparation of a Mineral Resource statement and to select an appropriate resource reporting cutoff grade. The West Graham in-pit Mineral Resource grade blocks are quantified above the base case cutoff grade, above the constraining pit shell, below topography and within the constraining mineralized domain (the constraining volumes).
- 13) Underground Mineral Resources for the West Graham Deposit are estimated from out of the pit shell and are reported at a base case cutoff grade of 0.7 % NiEq. The West Graham underground resource grade blocks were quantified above the base case cutoff grade, out of the constraining pit shell and within the constraining mineralized domain (the constraining volume).
- 14) As the LKE Deposit is deeper and narrower, a selected base case cut-off grade of 0.9 % NiEq is used to determine the underground MRE for the LKE Deposit. The LKE underground resource grade blocks were quantified above the base case cut-off grade and within the constraining mineralized domain (the constraining volume).
- 15) Based on the size, shape and orientation of the deposit, it is envisioned that both the West Graham and LKE deposit underground resources may be mined using the longhole open stoping mining method (a bulk mining method that has long been utilized in the Sudbury region).
- 16) NiEq cutoff grades consider metal prices of \$9.50/lb Ni, \$3.50/lb Cu, \$22.00/lb Co, \$1000/oz Pt, \$1,800/oz Pd and \$1,700/oz Au and consider metal recoveries of 90% for Ni, 90% for copper, 56% for Co, 69% for Pt, 68% for Pd and 68% for Au. Silver is not used.
- 17) NiEq grades are calculated using this formula: Ni (%) + [Cu (%) * 0.369] + [Co (%) * 2.318] + [Pt / 31.1 * 4.779] + [Pd / 31.1 * 8.602] + [Au / 31.1 * 8.124] with price assumptions of \$9.50/lb Ni, \$3.50/lb Cu, \$22.00/lb Co, \$1000/oz Pt, \$1,800/oz Pd and \$1,700/oz Au. Silver is not used.
- 18) For the West Graham Deposit, pit optimization and the in-pit base case cutoff grade of 0.3% NiEq considers a mining cost of US\$2.50/t rock and processing, treatment and refining, transportation and G&A cost of US\$38.00/t mineralized material, and an overall pit slope of 55 degrees, metal prices and process recoveries. The underground base case cutoff grade of 0.7 % NiEq considers a mining cost of US\$45.00/t rock and processing, treatment and refining, transportation, G&A cost of US\$45.00/t rock and process recoveries.
- 19) For the LKE Deposit, underground base case cut-off grade of 0.9 % NiEq considers a mining cost of US\$85.00/t rock and processing, treatment and refining, transportation, and G&A cost of US\$38/t mineralized material.
- 20) The estimate of Mineral Resources may be materially affected by environmental, permitting, legal, title, taxation, socio-political, marketing, or other relevant issues.